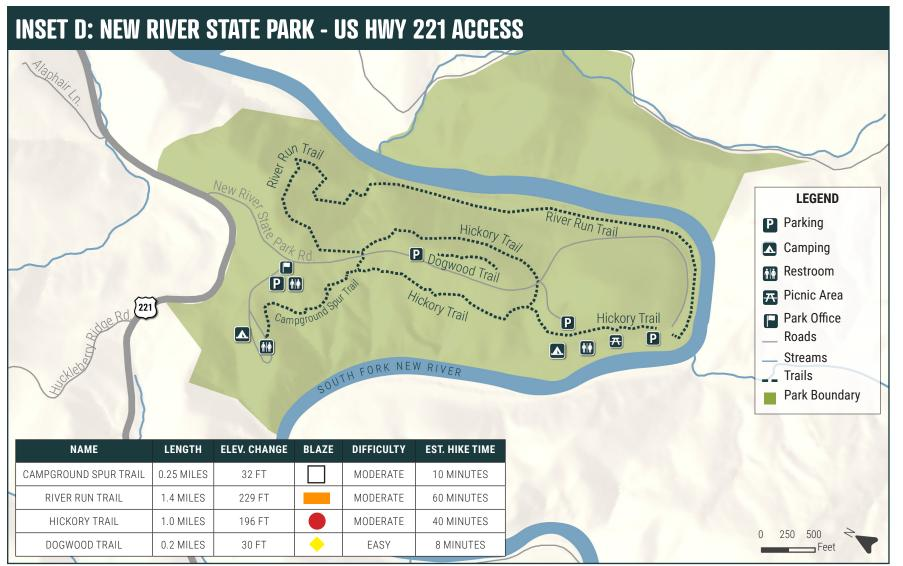


INSET B: MOUNT JEFFERSON STATE NATURAL AREA

(



Marcy Ln.

(Entrance to Park)

LENGTH ELEV. CHANGE BLAZE DIFFICULTY EST. HIKE TIM

N/A

N/A

MODERATE

EASY

123 MINUTES

43 MINUTES

PHOTO CREDIT: REVONDA CROW




PHOTO CREDIT: WESLEY BARKER





PHOTO CREDIT: NATALIE LEA





LEGEND

Parking Camping Restroom

R Picnic Area

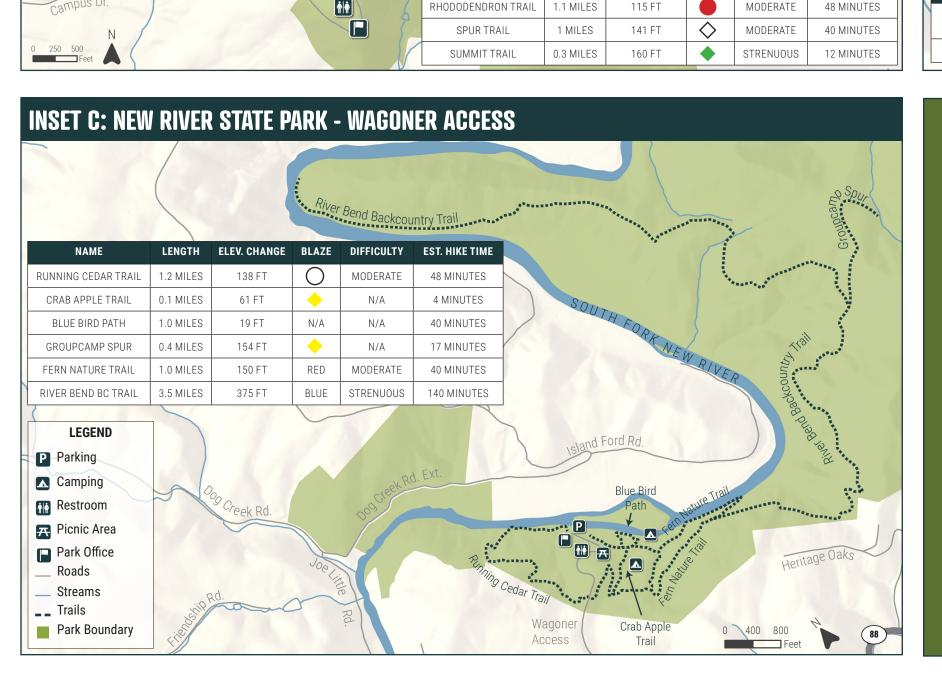
Roads

Streams

Walking Path

Park Boundary

Bike/Hike Trail



LOST PROVINCE TRAIL

MOUNTAIN RIDGE TRAIL

RHODODENDRON TRAI

0.75 MILES

2 MILES

1.1 MILES

764 FT

KNOW BEFORE YOU GO

311 FT

RULES IN STATE RECREATION AREAS

1.1 MILES

INSET E: LANSING CREEPER TRAIL PARK

LEGEND

P Parking

Overlook Restroom

Picnic Area Park Office

> Roads Streams Trails

Park Boundary

30 MINUTES

80 MINUTES

LENGTH ELEV. CHANGE BLAZE DIFFICULTY EST. HIKE TIME

STRENUOUS

- THE REMOVAL OF ANY PLANT, ANIMAL, ROCK, OR ARTIFACT IS PROHIBITED.
- ALL STATE PARKS ARE WILDLIFE PRESERVES. HUNTING AND TRAPPING ARE NOT PERMITTED. DO NOT FEED OR FRIGHTEN ANIMALS.
- PLACE TRASH IN PROPER RECEPTACLES. STATE LAW REQUIRES ALUMINUM CANS AND PLASTIC BOTTLES TO BE PLACED IN RECYCLING
- FIREARMS AND OTHER WEAPONS ARE PROHIBITED EXCEPT THAT THOSE WITH A PROPER PERMIT MAY POSSESS A CONCEALED HANDGUN IN PERMITTED AREAS AND UNDER THE REQUIREMENTS OF N.C.G.S. 14-415.11. ALL FIREARMS AND WEAPONS ARE PROHIBITED IN VISITOR CENTERS AND PARK OFFICES.
- FIREWORKS ARE PROHIBITED.

Long Branch Ro

NAME

MOUNTAIN BIKE/HIKING

TRAIL

PAVED WALKING PATH

- ALCOHOLIC BEVERAGES ARE PROHIBITED.
- PETS MUST BE ON AN ATTENDED LEASH NO LONGER THAN 6 FEET.
- FIRES ARE PERMITTED ONLY IN DESIGNATED AREAS.

FOR A FULL LIST OF RULES, HOURS, AND DIRECTIONS FOR STATE RECREATION AREAS IN ASHE COUNTY, PLEASE VISIT WWW.NCPARKS.GOV



PHOTO CREDIT: JOSEPH SHIMEL